

A NOTE USING THIS GUIDE...

Locator keys identify sites on this map, heading NW from the confluence of the Miami River and Biscayne Bay. Locator keys are in one of the following four categories:

- HISTORIC SITES: Blue numbers
- **RIVER BRIDGES: Blue letters**

POINTS OF INTEREST: Green numbers

AREA BUSINESSES: Red numbers

MIAMI RIVER BRIDGE Bascule (B); Fixed (F) Brickell Bridge (B) A Metro Mover Bridge (F) B South Miami Avenue (B) C

S.W. 2nd Avenue (B) E Interstate I-95 (3F) F West Flagler Street (B)H

S.R. 836/Dolphin Expwy. (F) K

N.W. 17th Avenue (B).....L

N.W. 22nd Avenue (B) M N.W. 27th Avenue (B).....N Railroad (B).....P

POINTS OF INTEREST

Beginning of Miami River Greenway. 1 James L. Knight Convention Center. 2 Metro-Mover "Fifth Street" Station . 3 Metro-Mover "Riverwalk" Station. . 4 Metro-Rail "Brickell" Station.....5 Miami-Dade Cultural Center 6 Stephen P. Clark

Government Center 7 Metro-Rail "Government Center" Station.....8

City of Miami Administration Building.....9 Metro-Rail "Culmer" Station 10

Miami-Dade Justice Building 12 **University of Miami** Metro-Rail "Civic Center" Station 14 Jackson Memorial Hospital 15 **Veterans Administration Hospital 16** Miami Marlins Ballpark 17

Metro-Rail "Airport" Station 20 Tri-Rail Airport Station.....21 Miami International Airport 22

Public Boat Ramp18

Miami Intermodal Center......19

HISTORIC MARKER SITE ■ The Historic Miami River.....1

Royal Palm Hotel 3 Miami Circle 4

J.W. Warner Place 9

Wagner Homestead 10

Fort Dallas......11

Scottish Rite Temple 12

Spring Garden14

Coppinger's Indian Village 16

Musa Isle......17

Miami River Rapids18

Brickell Park 5

Flagler Workers House 6 Jose Marti Park7 Miami River Inn8

CARIBBEAN SHIP SERVICES International Shipping Terminal

CASA FLORIDA Restaurant

www.casafloridamiami.com **(U)** CASABLANCA SEAFOOD BAR & GRILL CH2M

4 M 18th Te

€W.17th5

N.M. 16th Ter NW 16th S

N.W. 15th St.

N.W. 14th Ter.

N.W. 34th St

MW 2415 St.

341 NW South River Dr. Miami 33128 (305) 324-2040 • www.5thstmarina.com DR ADIBA MICHELLE ASH Restaurant

Area Detail

N. W. 27th St.

N.W. 26th St

N.W. 25th St

Lic. Real Estate Brokerage, Development & Financing (305) 439-9581 • www.simplymarinas.com **AECOM**

5TH STREET MARINA

Infrastructure Assets for Governments 800 Douglas Entrance, Coral Gables (305) 444-4691

ANTILLEAN MARINE International Shipping Terminal 3038 NW North River Drive (305) 633-6361 • www.antillean.com

APEX MARINE Yacht Dealer, Full Service Boatyard & Parts 2051 NW 11 ST. • (305) 608-2277 www.apexmarinerepair.com

APPELROUTH • FARAH & CO., P.A. Certified Public Accountants 999 Ponce de Leon Blvd. #625 (305) 444-0999 • appelrouth.com **ASTON MARTIN RESIDENCES**

Residential 300 Biscayne Blvd Way www.astonmartinresidences.com **ATCO MARINA**

28 NW North River Dr. Miami **BISCAYNE BAY PILOTS** Assisting International Shipping Vessels Navigating Port Miami River

www.bbpilots.com **BOXVAULT** Self Storage 123 SW North River Dr. Miami 33130

(305) 400-6657 • www.boxvault.com **BUNNELL FOUNDATION, INC.** Marine Construction

1320 NW 18 Avenue (305) 545-5902 • www.bunnellinc.com

3630 NW North River Dr. • (305) 633-7000

437 SW 2 ST • (786) 703-6983

River Restaurant and Seafood Market 400 NW North River Dr • (305) 371-4107 www.miami.regency.hyatt.com www.casablancaseafood.com

Full Service Engineering, Construction & Operations (305) 547-9123 • www.ch2m.com

> 668 NW 5 ST • (305) 371-7065 www.crust-usa.com DADE HERITAGE TRUST

Preservation • Education • Advocacy 190 SE 12 Terrace • (305) 358-9572 www.dadeheritagetrust.org

DOWNTOWN DEVELOPMENT AUTHORITY To grow, strengthen & promote Downtown Miami

(305) 579-6675 • www.miamidda.com **EBSARY** Foundation Company Since 1922 2154 NW North River Dr.

(305) 325-0530 www.ebsaryfoundationco.com **EPIC MARINA**

Mega Yacht Marina 250 Biscayne Blvd. Way (305) 400-6711 • www.epicmarina.com

EPIC RESIDENCES Residential 200 Biscayne Blvd. Way • (786) 245-8435 FAST CLEANING SOLUTIONS, LLC

Our Name is Solutions (786) 320-1567 FLORIDA INTERNATIONAL UNIVERSITY Hollo School of Real Estate

(305) 779-7898 • www.msire.fiu.edu FLORIDA DRAWBRIDGE State Drawbridge Operators

FLORIDA WOOD RECYCLING Wood Recycling (305) 885-1777 • www.buymulchdirect.com

TO GARCIA'S SEAFOOD GRILLE & FISH MARKET River Restaurant & Fish Market 398 NW North River Drive

(305) 375-0765 • www.garciasmiami.com **HURRICANE COVE** Marina & Boatyard 1884 NW North River Dr • (305)324-8004

HYATT HOTEL Riverfront Hotel & Special Evemts 400 SE Second Ave. • (305) 358-1234

www.hurricanecovemarine.com

MIAMI RIVER BUSINESSES ISLAND QUEEN

Sightseeing Cruises Bayside Marina, 401 Biscayne Blvd. (305) 379-5119

KW42nd St

NW 28th St.

N W.36th

N.W. 33rd St.

W 29th St.

www.islandqueencruises.com KIKI ON THE RIVER Modern Greek Restaurant 450 NW North River Dr. (786)-502-3243

www.kikiontheriver.com **MIAMI PARKING AUTHORITY** 40 NW Third St. Miami

(305) 373-6789 www.miamiparking.com **MIAMI RIVER COMMISSION** 1407 NW 7 Street, Suite 2

(305) 644-0544 www.miamirivercommission.org **MIAMI RIVERFRONT RESIDENCES**

2601 NW 16 ST Road (786) 456-4700

www.miamiriverfrontresidences.com **MODERA RIVERHOUSE** Apartment Rentals

(877) 873-8899 www.moderariverhouse.com THE NATURE CONSERVANCY

1170 NW 11 Street

Protecting Nature Preserving Life (305) 445.8352 • www.nature.org/florida NEO LOFTS Residential

South River Dr. Miami 33130 (305) 324-6958 **ONE RIVER POINT**

Residential 24 SW 4th ST. (305) 809-7566 www.oneriverpoint.com

P & L TOWING Marine Towing, Ship Assist & Agency Services 1883 NW 7 Street, Suite 5 (305) 644-3034 • www.pandltowing.com RAILS-TO-TRAILS CONSERVANCY THE MIAMI FOUNDATION

> **COCA-COLA FOUNDATION** www.railstotrails.org www.miamifoundation.org RIVERFRONT

> > Residential

92 SW 3 ST • (786) 453-3220

RMK MERRILL-STEVENS Full Service Shipyard 881 NW 13th Avenue • (305) 324-5211 www.rmkmerrill-stevens.com

836)

112)

W3345

W. 32m/St

W. Stat St

RW30thSt

N.W.23rd Ter

N.W.19th

XW17th 5

S.W. 17th |

S.W. 17th To

SW.19th 1

S.W. 20th 3

S.W.22SL

N.W.16th

N.W.25th St.

KW 19th St.

16

Compliments of **SANDY O'NEIL**

SEASPICE Seafood Brasserie & Lounge 422 NW North River Dr. (305) 440-4200 info@seaspicemiami.com

www.seaspicemiami.com

SEVENSON ENVIRONMENTAL **SERVICES INC.**

Environmental Dredging

(716) 284-0431 www.sevenson.com SIR SPEEDY BRICKELL

Print • *Signs* • *Marketing* 111 NW 22 Avenue • (305) 285-1401 www.sirspeedycolor.com

THRILLER MIAMI Speedboat Adventures Bayside Marina, 401 Biscayne Blvd. (305) 371-3278

> **TOW BOAT US** 24-Hour Marine Services (305) 358-1486 info@towboatusmiami.com www.towboatusmiami.com **VIVIANNE SWIETELSKY**

www.thrillermiami.com

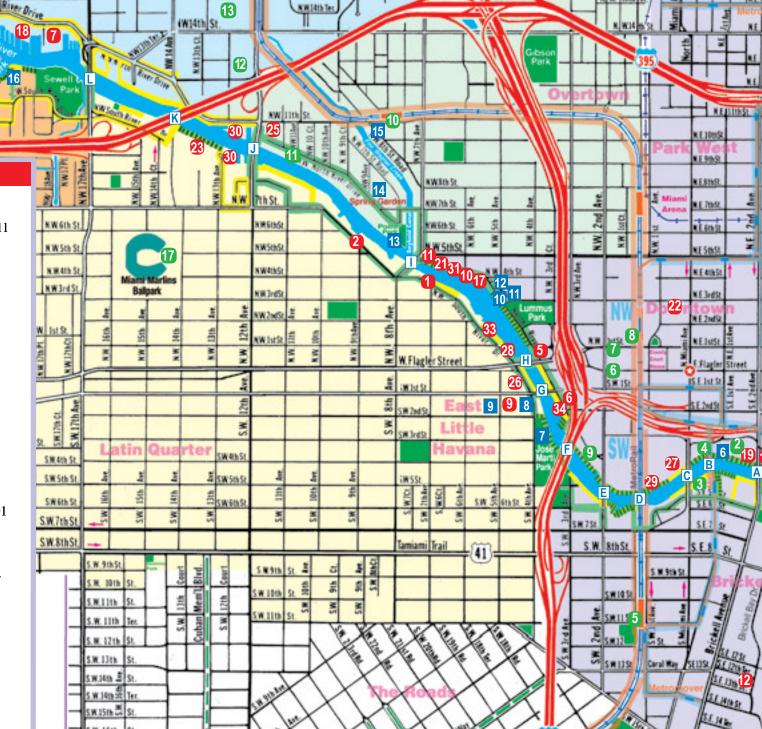
& JOSEPH HAWLIK Global Luxury Realtor 4000 Ponce de Leon Blvd. Suite 700 Coral Gables 33146 • (305) 502-1345 www.vsmiamiproperties.com

> **VOLAERO** Cutting Edge Drone Imagery (786) 226-8404 www.volaerodrones.com

> > WATER MANAGEMENT

TECHNOLOGIES Scavenger Water De-Contamination Vessel (954) 668-6937 www.scavengervessel.com

THE WHARF Outdoor Dining & Event Space 114 SW North River Dr. (305) 906-4000 www.wharfmiami.com



N.W. 31st St.

N.W.30th St.

N.W. 29th Ter.

N.W. 36th St.

NW 35th St.

N.W. 34th Tec

N.W.34th St.

N.W. 33rd St.

N.W.32nd St.

E KW78hSt. 2

IN WYZZESŁ

₹ XWXXbSt.

NW24thSt.

NW23rdSt

★ Rickenbacker Causeway to Virginia Key & Key Bi

N.E.35th S

EE33450.

ME Dad St.

ME3htSt.

ME 30th St.

M.E. 28th St.

M.E. 27th St.

BISCAYNE

City of Miami

Enhancement

Neighborhood

Allapattah

Downtown

Little Havana

Miami River Greenway

Proposed Riverwalk

Existing On-Road Greenway

Proposed On-Road Greenway

Flagami

Overtown

Existing Riverwalk

Scale of Miles

Team

NET Office Areas

BAY



SYNDA OMEIT Lo szuəuijduo@









MIAMIDDA









RICHARD A. BUNNELL, President

cofferdams • bridges • peri

narinas • docks • seawalls • p

305.547.9123 moo.m2ho.www

adineering, construction, and operation

A global leader in full-service

TTAYH

JAAHW BHT

DadeHeritage Irust.org

of the Miami River

Celebrating the Rich Heritage

FS 👄 🗰 🔳 💷





& DATA TECHNOLOGIES CUTTING EDGE DRONE IMAGERY

86 245 8435•200 Biscayne Blvd Wa



8687.677.208 msire.fiu.edu

MULCH

Real Estate in International Master of Science





moo.sninsmoiq9.www•1178.004.208 151 Biscayne Blvd. Way•Miami 33131 ANIBAM

Cana



ANIAAM ГЭВИН ЗТВЕЕТ

11 NW 22 Avenue • 305-285-1401 Lead Generation Branding

 Promotional Products Mobile Marketing Direct Marketing Signs, Posters, Banners • Printing & Copies BUNT | SIGNS | WARKETING

GRAB YOUR AUDIENCE! www.miamiparking.com 849-878-808 82128 J7, imaiM



City Commission designated the Miami River Rapids Archaelogical Zone the U.S. The mill was abandoned in the Third Seminole War. In 1990, the year earned \$24,000 selling "Ferguson's Florida Arrow Root" throughout just east of the park. The water driven mill employed 25 people and one Ferguson operated a coontie starch mill over a stream with remnants In the 1840s, George Washington Ferguson and Thomas Jefferson

which continues a short distance to the west. canal begins at NW 24th Avenue near the end of the river's north fork, Miami Canal drainage project. The man-made

edi to gningdo diw SIPI ni besses sbiger water spilled down a 6 foot natural ridge. The river rapids just south of the park. Everglades The north fork of the Miami River began with



IIAMI RIVER RAPIDS.

cosnkee and Seminole cultures. until 1964 as one of the successful operations that helped preserve Mic tor wrestling, tropical plants and a zoo were featured. Musa Isle operated A Seminole village was added in 1919. A trading post, craftwork, alliga



wooden tower enabled tour-Where the river began. A 1907 trom the mouth to the rapids səlim 2.4 gninnur tsod ləədw Inudie cruise" on a paddle-It was the last stop of a 50¢ botanical name for banana.

ists to view the Everglades.

area's first mail order fruit business operated as Musa Isle after the Otis Richardson established a fruit grove here in 1896. Later, the

MUSA ISLE

the Indians. Henry, Jr. learned to wrestle alligators and taught this skill to area opened to tourists to provide income, food and medical attention for on the grounds were allowed to stay. More chickees were added and the son, he developed the gardens as a botanical showcase. Indians camping came to Miami to plant the grounds of Flagler's Royal Palm Hotel. With his land bought in 1911 by Henry Coppinger, Sr., a noted horticulturalist who dens, Alligator Farm and Seminole Indian Village. It opened in 1917 on Florida's first commercial Indian village was Coppinger's Tropical Gar-

COPPINGER'S INDIAN VILLAGE..

set. The residence is on the National Register of Historic Buildings. Hospital) to develop a palatial residence in the style of the Hindu Temple (tamous Miami architect who designed the City Spring Garden subdivision, hired August Geiger

ing completed, John Seybold, the owner of the Temple movie set was removed after the filmwas filmed in Spring Garden. When the Hindu In 1919 "The Jungle Trail" motion picture

neighborhood by the City Commission in 1997. lawyers and businessmen. Spring Garden was designated a historic Zfoneman Douglas, Miami baker John Seybold, and several doctors, Miami Herald editor Frank Stoneman as well as his daughter Marjorie eclectic collection of artists and professionals. Its early residents included

bring Garden was formed as a subdivision in 1919. It is home to an

site from medium density (R3) residential to Parks and Recreation. Royal Palm Hotel to Alligator Joe's. The City of Miami rezoned this historic

would take a paddlewheel boat from the River Greenway. Miami's first tourists Park is the newest park on the Miami 1895-1915. Today, Spring Garden Point tion, occupied this location between Alligator Joe's, an original tourist attrac-



ed this property within the designated Lummus Park Historic District. Miami Scottish Rite Temple Association. The City of Miami recently includ-



ziggurat root. The original and present owner is the tion in elements such as two-headed eagles and a for combining classical detail with Art Deco abstrac-The Art Deco, Egyptian inspired temple is notewortny tects Kiehnel and Elliot, an important Miami firm. This 1922 building was designed and built by archi-

SCOTTISH RITE TEMPLE ...

Fort Dallas a historic site in 1984. scheduled historical re-enactments. The City Commission designated Fort Dallas and the Wagner Homestead are prominently displayed in and re-built in Lummus Park.

rallied the community. By agreement with the city, it was disassembled house, post office and a tea room. A plan to destroy the building in 1925 Subsequent uses of the building were a trading post, the County court-Seminole War.



the site in preparation for the 3rd the Army reopened "Fort Dallas" on for the 1849 California gold rush, ried at that site. After English left is built from oolitic limestone quar bank of the Miami River's mouth. It 🌌 lish plantation located on the north

South Florida's

Freshest Seafood

ORT DALLAS / WILLIAM ENGLISH SLAVE....

restoration. The City Commission designated the Wagner Homestead a tage Irust, a private preservation group who undertook relocation and Development in the 1920s prompted its donation to the Dade Herishingled example of mid-19th century shelters.

The Dade County pine house is a hand-hewn, peg fastened and wood-

wooden church, which burned down in 1892. included a coontie mill and Miami's small Wagner, an 1855 pioneer, whose homestead est standing house. It was built by William This pre-1858 structure is the county's old-



WAGNER HOMESTEAD.....10



W. WARNER PLACE

.5891 ni noissimmoJ ytiJ eht yd eti

of Historic Places and was designated a historic Miami River Hotel is on the National Register toric Inn in the late 1980's. The active Historic structed in 1906. Sallye Jude, restored the his-The HISTORIC RIVER INU MIAMI was con-



HISTORIC RIVER INN MIAMI

after a Cuban Independence hero and poet. ing the Mariel boat lift. The site became Jose Marti Park in 1984, named known as "tent city", housing Cuban political refugees who fled Cuba dur-Dozens of similar camps existed along the river. In 1980 the location was tools, projectile points, an Indian woman's grave and other artifacts.



ered pottery shards, shell Excavations in 1982 recovdredged in the early 1900s. served beneath river fill camp, circa 400 A.D., prethe site was an indian

OSE MARTI PARK.

fouse a historic site in 1983

on the Miami River. The City Commission designated the Hagler Workers size and type in downtown Miami. It has been moved to Fort Dallas Park gabled, shingled roof. The one remaining is the only structure of its age, tage", was constructed in 1897 from native pine with a Avenues. This frame vernacular style "Royal Palm Cot-

now SE 1st and 2nd Street, between SE 1st and 2nd ment by constructing 30 similar houses along what is When the hotel was built, he offered ongoing employrailroad, the Royal Palm Hotel and other developments. Henry Flagler arrived in the late 1800s to build the

ELAGLER WORKERS HOUSE.

founders, Mary Brickell. In 1871 the Brickell Brickell Park is named after one of Miami's

archeological survey discovered the remains of

the first trading post in Miami. In 2000 an

family had a home on this location, and owned

finished contstruction of the publicly-accessible riverwalk. ITOS ni bns lleweas s'atis ant to tnamasalqar batalqmos ytirontuA tnam Water Management District, City of Miami and the Downtown Develop-

The State of Florida, Florida Inland Navigation District, South Florida

D.A 027 ezirza et lindian Village circa 750 B.C. ings were planned for construction. The south bank of the Miami River's

site when two residential buildtory archeological survey of the was discovered during a manda-A 2,000 year-old stone circle

the Tequestan burial ground in Brickell Park.

MIAMI CIRCLE.

The luxurious hotel was Miami's first major Hotel Company, built the Royal Palm Hotel. East Coast Railroad and Florida East Coast In 1896 Henry Flagler, owner of Florida

ROYAL PALM HOTEL.

Miami River Greenway.

five star Mandarin Oriental Hotel, surrounded by the publicly-accessible Brickell Key has several residential buildings, retail, office space, and the river's shore, brickell point, and Claughton Island. Today the beautiful 1912-1914 the sediment was dredged and used to fill portions of the entry of large commercial vessels in the lower Miami River, so between three weeks, as the water levels there dropped. The sediment blocked opened in 1912, a massive flow of water from the Everglades lasted the project was the creation of the Miami Canal. When the Miami Canal



when Florida Governor Napoleon B. Claughton Island, was made in 1909 Brickell Key, previously known as

attraction, trading post, etc. were all located on the Miami River.

nated from the river. Miami's first inhabitants (1500 B.C.), hotel, tourist word "Miami" is a Tequestan Indian term for "sweet water" which ema-1910 the Miami River was the City's main source of drinking water. The The Miami River was central to the birth of the City of Miami. Until

THE HISTORIC MIAMI RIVER

Miami River Historic Sites

15th Annual

Miami River

Map & Guide

ULTRA-LUXURY LIVING ON THE MIAMI RIVER A selection of extraordinary homes for the discerning few by Rafael Viñoly





DouglasElliman

KAR






ENVIRONMENTAL DREDGING-REMEDIAL CONSTRUCTION

radiological waste materials Dredging, dewatering & liquids/solids separation Sediment cappingIn-situ/ex-situ solidification and stabilization • Chemical treatment/heavy metals fixation • Slurry wall & trench construction
• Collection, recovery & treatment Temporary & mobile water treatment system design, installation and O&M 2749 Lockport Rd, Niagara Falls, NY 14305





















Appelrouth.com

The Riverfront


92 SW 3rd St. #100, Miami FL 33130

Direct 786.453.3220









ON THE HISTORIC MIAMI RIVER AND BEAUTIFUL BISCAYNE BAY



HAPPY HOUR • HALF PRICE OYSTERS

Area Businesses

 Points of Interest Historic Sites

Includes

Miami River

District

Public Riverwalks

A PUBLICATION OF THE MIAMI RIVER COMMISSION www.miamirivercommission.org